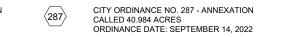

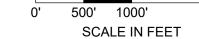
CITY OF UHLAND ORDINANCES

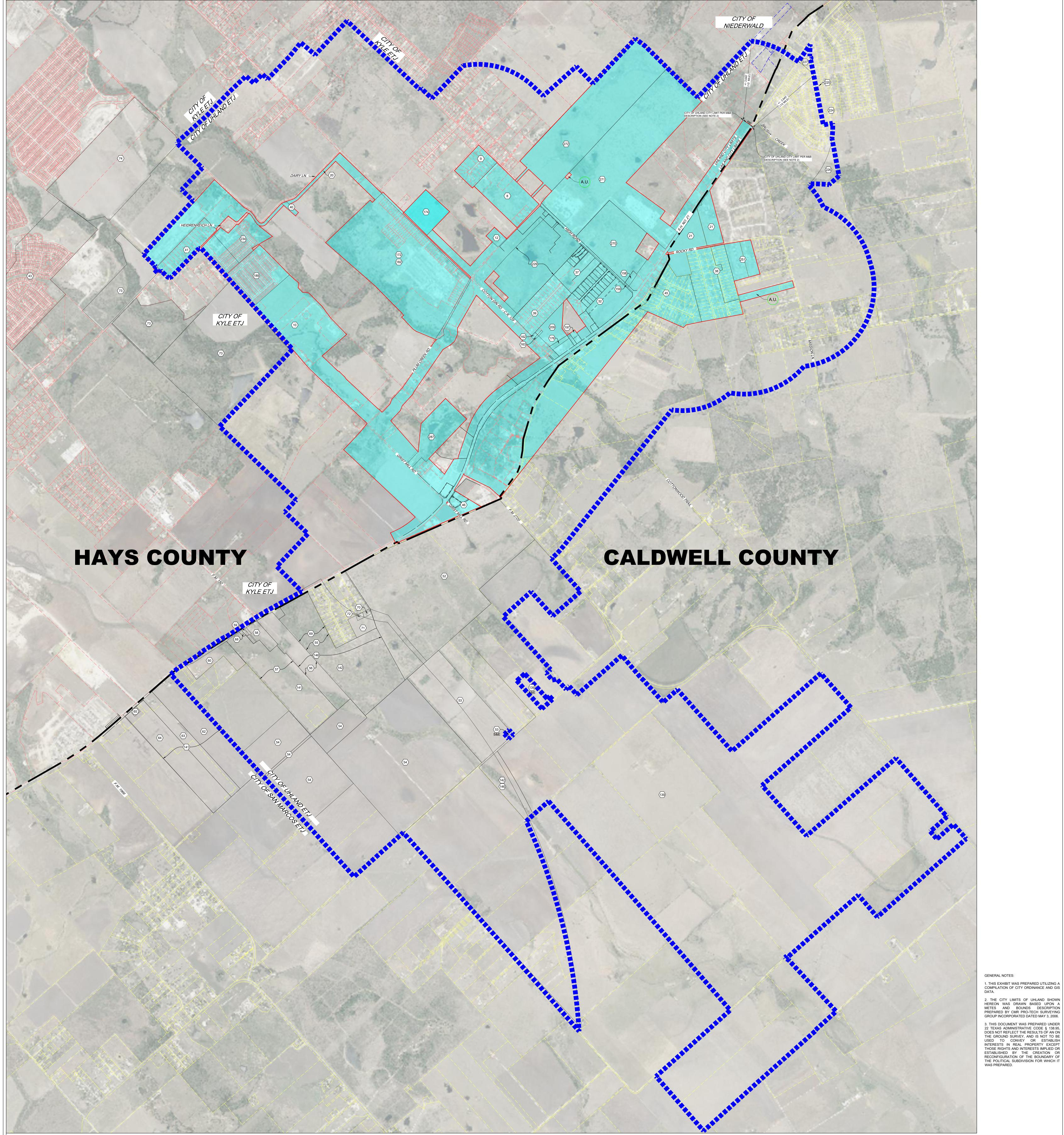
$\langle 8 \rangle$	ORDINANCE NO. 8 - ANNEXATION CALLED 50 ACRES	$\langle 46 \rangle$	CITY ORDINANCE NO. 46 - ANNEXATION CALLED 10.00 ACRES	$\langle 62 \rangle$	CITY ORDINANCE NO. 62 - ETJ EXPANSION CALLED 224 ACRES	(139)	CITY ORDINANCE NO. 139 - ETJ EXPANSION CALLED 2,455.8 ACRES	<
	ORDINANCE DATE: AUGUST 30, 1985		ORDINANCE DATE: JULY 7, 2004 DOC. NO. 04020067, O.P.R.H.C.T.		ORDINANCE DATE: JUNE 6, 2007 VOL. 497, PG. 453, O.P.R.H.C.T.		SAVE AND EXCEPT - CALLED 10.38 ACRES ORDINANCE DATE: NOVEMBER 6, 2013	
	ORDINANCE NO. 9 - ANNEXATION			_				
$\langle 9 \rangle$	TRACT ONE: CALLED 21.930 ACRES "SUNNY RIDGE"	$\langle 52 \rangle$	CITY ORDINANCE NO. 52 - ETJ EXPANSION	63	CITY ORDINANCE NO. 63 - ETJ EXPANSION	4.4	CITY ORDINANCE NO. 141 - PARTIAL RELEASE OF AREA FROM UHLAND ETJ TO CITY OF SAN MARCOS	
	TRACT TWO: CALLED 0.657 ACRES	\ <u>32</u>	CALLED 405.19 ACRES	\ <u>.</u>	CALLED 39.95 ACRES	(141)	CALLED 209.9 ACRES	``
	ORDINANCE DATE: JULY 23, 1985		ORDINANCE DATE: JUNE 6, 2007 VOL. 497, PG. 407, O.P.R.H.C.T.		ORDINANCE DATE: JUNE 6, 2007 VOL. 497, PG. 466, O.P.R.H.C.T.		CITY ORDINANCE NO. 141 - PARTIAL RELEASE OF AREA FROM CITY OF SAN MARCOS TO UHLAND CALLED 1.714.4 ACRES	
\frown	ORDINANCE NO. 10 - ANNEXATION		VOL. 497, FG. 407, O.F.IX.II.O.T.		VOE. 497, FG. 400, O.F.IX.II.O.T.		ORDINANCE DATE: JANUARY 7, 2013	
$\langle 10 \rangle$	CALLED 55 ACRES AND 43 ACRES		CITY ORDINANCE NO. 53 - ETJ EXPANSION	\frown	CITY ORDINANCE NO. 64 - ETJ EXPANSION		CITY ORDINANCE NO. 142. EXHIBIT "B"	,
	ORDINANCE DATE: JANUARY 15, 1986	$\langle 53 \rangle$	CALLED 120 ACRES	$\langle 64 \rangle$	CALLED 80 ACRES		CITY ORDINANCE NO. 143, EXHIBIT "A" & "B"	<
	·		SAVE AND EXCEPT CALLED 1.00 ACRE	\smile	ORDINANCE DATE: JUNE 6, 2007		CITY ORDINANCE NO. 145, EXHIBIT "B"	
$\langle 12 \rangle$	CITY ORDINANCE NO. 12 - ANNEXATION		ORDINANCE DATE: JUNE 6, 2007		DOC. 497, NO. 475, O.P.R.H.C.T.		CITY ORDINANCE NO. 146, EXHIBIT "A" & "B"	
	CALLED 5.00 ACRES		VOL. 497, PG. 412, O.P.R.H.C.T.			(158)		
	ORDINANCE DATE: FEBRUARY 5, 1986			65	CITY ORDINANCE NO. 65 - ETJ EXPANSION	130	CITY ORDINANCE NO. 158 - ANNEXATION	<
			CITY ORDINANCE NO. 54 - ETJ EXPANSION TRACT #1 ~ CALLED 309.6 ACRES	05	CALLED 1.27 ACRES		CALLED 1.9235 ACRES	
<pre>20></pre>	CITY ORDINANCE NO. 20 - ANNEXATION CALLED 50' STRIP	\frown	TRACT #1 ~ CALLED 309.0 ACRES		ORDINANCE DATE: JUNE 6, 2007 DOC, 497, NO, 483, O.P.R.H.C.T.		ORDINANCE DATE: MARCH 4, 2015 VOL. 5153. PG. 459. O.P.R.H.C.T.	
	ORDINANCE DATE: DECEMBER 2, 1987	< 54 >	TRACT #3 ~ CALLED 100 ACRES	\frown	DOC. 431, NO. 403, O.F.N.H.C.T.	_	VOL. 3133, FG. 438, O.F.IV.II.C.I.	/
	ONDINANCE BATE. DECEMBER 2, 1007	\smile	TRACT #4 ~ CALLED 3.17 ACRES	$\langle 67 \rangle$	CITY ORDINANCE NO. 67	(159)	CITY ORDINANCE NO. 159 - ANNEXATION	/
	CITY ORDINANCE NO. 21 - ANNEXATION		TRACT #5 ~ CALLED 50.41 ACRES	\smile	SEE ORDINANCE 73		CALLED 0.2019 ACRE	
$\langle 21 \rangle$	CALLED 19.87 ACRES (EXHIBIT A I) AND CALLED 19.87 ACRES (EXHIBIT A II)		ORDINANCE DATE: JUNE 6, 2007				ORDINANCE DATE: MARCH 4, 2015	
	ORDINANCE DATE: APRIL 6, 1988		VOL. 497, PG. 489, O.P.R.H.C.T.		CITY ORDINANCE NO. 68 - ETJ EXPANSION	\frown	VOL. 5153, PG. 453, O.P.R.H.C.T.	
_				$\langle 68 \rangle$	CALLED 0.45 ACRE	<162>		
$\langle 32 \rangle$	CITY ORDINANCE NO. 32 - ANNEXATION	< 55 >	CITY ORDINANCE NO. 55 - ETJ EXPANSION		ORDINANCE DATE: JULY 11, 2007		CITY ORDINANCE NO. 162 - ANNEXATION	
<u>\</u>	CALLED 58.15 ACRES ORDINANCE DATE: JUNE 4. 1997		CALLED 151.614 ACRES ORDINANCE DATE: JUNE 6, 2007		VOL. 502, PG. 486, O.P.R.C.C.T.		CALLED 0.50 ACRE ORDINANCE DATE: AUGUST 5, 2015	1
	ORDINANCE DATE. JUNE 4, 1997		VOL. 502, PG. 477, O.P.R.H.C.T.	\frown	CITY ORDINANCE NO. 69 - ETJ EXPANSION	400	ORDINANCE DATE. AUGUST 3, 2013	/
\frown	CITY ORDINANCE NO. 37 - ANNEXATION			6 9	CALLED 151.614 ACRES	<163>	CITY ORDINANCE NO. 163 - ANNEXATION	
$\langle 37 \rangle$	CALLED 27.84 ACRES	56	CITY ORDINANCE NO. 56 - ETJ EXPANSION		ORDINANCE DATE: JULY 11, 2007		60 FOOT ACCESS EASEMENT - CALLED 0.55 ACRE	
	ORDINANCE DATE: JUNE 2, 1999		CALLED 52.014 ACRES		VOL. 502, PG. 499, O.P.R.C.C.T.	_	ORDINANCE DATE: AUGUST 5, 2015	
			ORDINANCE DATE: JUNE 6, 2007	\frown		(172)		``
$\langle 38 \rangle$	CITY ORDINANCE NO. 38 - ANNEXATION		VOL. 497, PG. 421, O.P.R.H.C.T.	<pre>70></pre>	CITY ORDINANCE NO. 70 - ETJ EXPANSION		CITY ORDINANCE NO. 172 - ANNEXATION	
\ <u>30</u>	CALLED 20 ACRES AND 50 ACRES ORDINANCE DATE: MARCH 1, 2000	\frown	CITY ORDINANCE NO. 57 - ETJ EXPANSION	\smile	CALLED 1.00 ACRE ORDINANCE DATE: JULY 11, 2007		CALLED 223.942 ACRES ORDINANCE DATE: APRIL 7, 2016	
	ORDINANCE DATE. MARCH 1, 2000	$\langle 57 \rangle$	CALLED 99.726 ACRES		VOL. 502, PG. 507, O.P.R.C.C.T.	474	ORDINANCE DATE: APRIL 7, 2016	/
_	CITY ORDINANCE NO. 39 - ANNEXATION	\smile	ORDINANCE DATE: JUNE 6, 2007	_	VOL. 302, 1 0. 307, 0.1 .N.0.0.1.	(174)	CITY ORDINANCE NO. 174 - ANNEXATION	<
$\langle 39 \rangle$	CALLED 38.237 ACRES		VOL. 497, PG. 429, O.P.R.H.C.T.	$\langle 71 \rangle$	CITY ORDINANCE NO. 71 - ETJ EXPANSION		CALLED 26.385 ACRES	
	ORDINANCE DATE: JUNE 2, 2000				CALLED 13.022 ACRES	\frown	ORDINANCE DATE: APRIL 7, 2016	
	DOC. NO. 26264, O.P.R.H.C.T.	58	CITY ORDINANCE NO. 58 - ETJ EXPANSION		ORDINANCE DATE: JULY 11, 2007	<176>		
		<u></u>	CALLED 12.00 ACRES		VOL. 502, PG. 514, O.P.R.C.C.T.	\smile	CITY ORDINANCE NO. 176 - ANNEXATION	- {
	CITY ORDINANCE NO. 40 - ANNEXATION CALLED 2.00 ACRES		ORDINANCE DATE: JUNE 6, 2007 VOL. 497, PG. 497, O.P.R.H.C.T.	\frown	CITY ORDINANCE NO. 72 - ETJ EXPANSION		CALLED 2.10 ACRES ORDINANCE DATE: APRIL 7, 2016	``
$\langle 40 \rangle$	ORDINANCE DATE: JUNE 7, 2000		VOL. 497, PG. 497, O.P.R.H.C.T.	72	CALLED 1.00 ACRE		ORDINANCE DATE: APRIL 7, 2016	
	DOC. NO. 26265. O.P.R.H.C.T.		CITY ORDINANCE NO. 59 - ETJ EXPANSION	\sim	ORDINANCE DATE: JULY 11, 2007	\frown	CITY ORDINANCE NO. 182 (CORRECTING ORDINANCE 172)	/
		50	CALLED 0.763 ACRE		VOL. 502, PG. 524, O.P.R.C.C.T.	<182>	NET AREA = 223.942 ACRES	/
\frown	CITY ORDINANCE NO. 41 - ANNEXATION	(59)	CALLED 0.763 ACRE			\smile	(CALLED 247.559 ACRES S&E CALLED 23.617 ACRES)	
$\langle 41 \rangle$	CALLED 29.98 ACRES		CALLED 2.00 ACRE	\frown	CITY ORDINANCE NO. 73 (REPEALS ORDINANCE NO. 67) RELEASE OF ETJ		+/- 50' X 2000' AREA	
	ORDINANCE DATE: SEPTEMBER 6, 2000		ORDINANCE DATE: JUNE 6, 2007	$\langle 73 \rangle$	CALLED 249.51 ACRES		ORDINANCE DATE: SEPTEMBER 26, 2016	
	DOC. NO. 26266, O.P.R.H.C.T.		VOL. 497, PG. 506, O.P.R.H.C.T.		CALLED 72.47 ACRES	\frown	DOC. NO. 16033239, O.P.R.H.C.T.	`
\frown	CITY ORDINANCE NO. 43 - RELEASE OF ETJ TO THE CITY OF KYLE	\frown	CITY ORDINANCE NO. 60 - ETJ EXPANSION		CALLED 67.180 ACRES ORDINANCE DATE: JULY 11, 2007	<183>	CITY ORDINANCE NO. 183 (CORRECTING ORDINANCE 174)	
$\langle 43 \rangle$	CALLED 187.984 ACRES	< 60 >	CALLED 20.97 ACRES		VOL. 3913, PG. 497, O.P.R.H.C.T.	\smile	+/- 50' X 1,000' STRIP AND +/- 50' X 2,000' STRIP	1
	ORDINANCE DATE: FEBRUARY 6, 2002	\sim	ORDINANCE DATE: JUNE 6, 2007				ORDINANCE DATE: SEPTEMBER 26, 2016	1
	·		VOL. 497, PG. 444, O.P.R.H.C.T.		CITY ORDINANCE NO. 74 - RELEASE OF ETJ		·	
	CITY ORDINANCE NO. 45 - ANNEXATION			$\langle 74 \rangle$	CALLED 200.668 ACRES			
$\langle 45 \rangle$	CALLED 54.89 ACRES				ORDINANCE DATE: JULY 11, 2007			
	ORDINANCE DATE: JUNE 5, 2002				VOL. 3217, PG. 458, O.P.R.C.C.T.			


	(189)	CITY ORDINANCE NO. 189 - ANNEXATION CALLED 50.9829 ACRES ORDINANCE DATE: AUGUST 2, 2017 DOC. NO. 17027642, O.P.R.H.C.T.
ID ETJ TO CITY OF SAN MARCOS OF SAN MARCOS TO UHLAND	(197)	CITY ORDINANCE NO. 197 -ANNEXATION CALLED 1.00 ACRE ORDINANCE DATE: OCTOBER 4, 2017 DOC. NO. 17037979, O.P.R.H.C.T.
	209	CITY ORDINANCE NO. 209 - ANNEXATION CALLED 16.72 ACRES ORDINANCE DATE: AUGUST 1, 2017 DOC. NO. 18028381 O.P.R.H.C.T.
	224	ORDINANCE NO. 224 - RELEASE OF ETJ CALLED 2.94 ACRES ORDINANCE DATE: APRIL 17, 2019
	225	ORDINANCE NO. 225 - RELEASE OF ETJ CALLED 6.92 ACRES ORDINANCE DATE: APRIL 17, 2019
	226	ORDINANCE NO. 226 - ETJ EXPANSION CALLED 13.57 ACRES ORDINANCE DATE: APRIL 17, 2019
	227	ORDINANCE NO. 227 - ETJ EXPANSION CALLED 4.65 ACRES ORDINANCE DATE: MAY 22, 2019
	229	ORDINANCE NO. 229 - ANNEXATION CALLED 103.472 ACRES ORDINANCE DATE: JULY 17, 2019 DOC. NO. 19033004, O.P.R.H.C.T.
	234	ORDINANCE NO. 234 - ANNEXATION CALLED 38.812 ACRES ORDINANCE DATE: SEPTEMBER 11, 2019 DOC. NO. 19033558, O.P.R.H.C.T.
	251	ORDINANCE NO. 251 - ANNEXATION CALLED 24.90 ACRES ORDINANCE DATE: NOVEMBER 4, 2020
	270	ORDINANCE NO. 270 - ANNEXATION CALLED 77.86 ACRES (AND ABUTTING R.O.W.) ORDINANCE DATE: OCTOBER 13, 2021
	271	ORDINANCE NO. 271 - ANNEXATION CALLED 268.63 ACRES (AND ABUTTING R.O.W.) ORDINANCE DATE: OCTOBER 13, 2021
	272	ORDINANCE NO. 272 - ANNEXATION CALLED 187.782 ACRES (AND ABUTTING R.O.W.) ORDINANCE DATE: OCTOBER 13, 2021












CITY OF UHLAND CITY LIMITS AND ETJ MAP HAYS COUNTY AND CALDWELL COUNTY, TEXAS



3. THIS DOCUMENT WAS PREPARED UNDER 22 TEXAS ADMINISTRATIVE CODE § 138.95, DOES NOT REFLECT THE RESULTS OF AN ON DOES NOT REFLECT THE RESULTS OF AN ON THE GROUND SURVEY, AND IS NOT TO BE USED TO CONVEY OR ESTABLISH INTERESTS IN REAL PROPERTY EXCEPT THOSE RIGHTS AND INTERESTS IMPLIED OR ESTABLISHED BY THE CREATION OR RECONFIGURATION OF THE BOUNDARY OF THE POLITICAL SUBDIVISION FOR WHICH IT WAS PREPARED.

1. THIS EXHIBIT WAS PREPARED UTILIZING A COMPILATION OF CITY ORDINANCE AND GIS DATA.